Transportation Research Board National Roundabout Conference

Using Design Visualizations to Address Safety Issues

presented by
Marilyn Kuntemeyer, P.E.
Senior Transportation Engineer
David Evans and Associates
Denver, Colorado
May 23, 2005



Initial Application of Design Visualization

Intersection of Douglas/North Douglas Highway, Juneau AK

Victor Salemann, PE, Project Manager
Scott Soiseth, PE, Project Engineer
Victor Vaskelis, Designer
Ourston Roundabout Engineering Subconsultant



Visualization Basics

- Plan View
- Grading
- 3D Modeling
- Surface Rendering
- Surface Textures
- Obtain Viewpoint
- Insert Model into Viewpoint

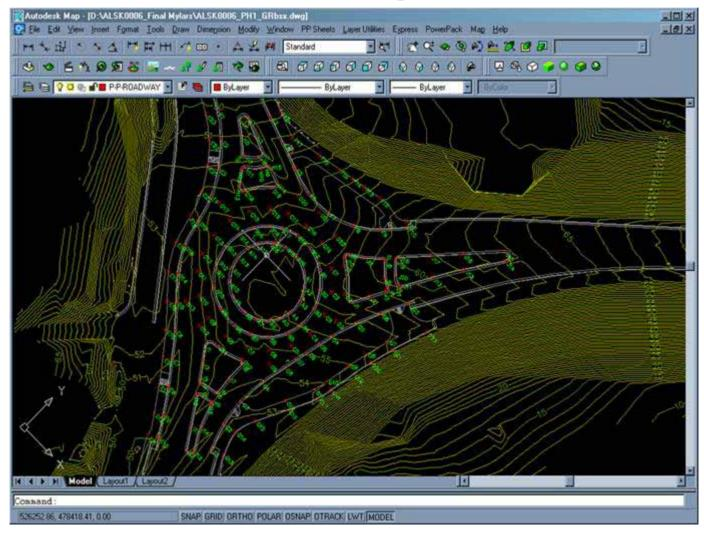


Plan View



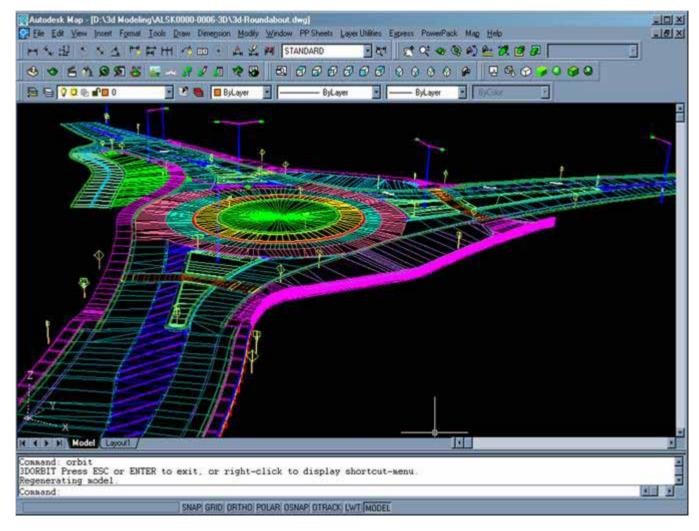


Grading



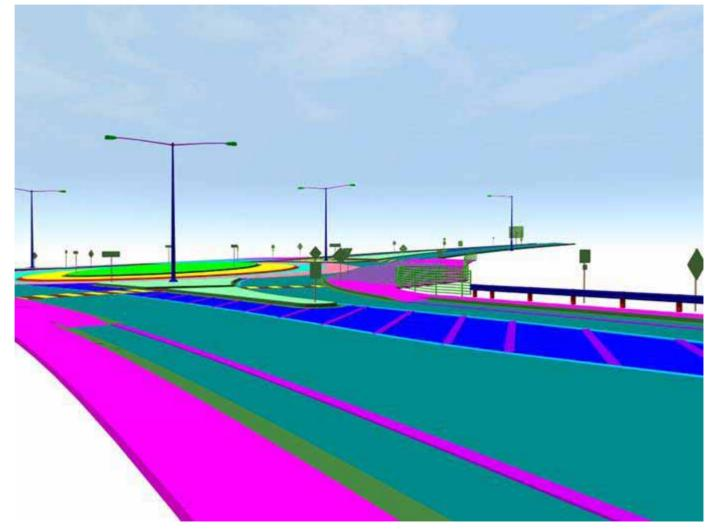


3D Modeling





Rendering





Texturing





Obtain Viewpoint





Insert Model into Viewpoint





Design Visualization Applications

- Grading
- Sight Distance
- Signing
- Utilities and Structures



Grading Review

- Roundabout cross-slopes
- Integration of approach grades
- Wall requirements



Roundabout Cross-slope

Juneau, AK





Roundabout Cross-slope

Woodinville, WA





Approach transitions

Juneau, AK





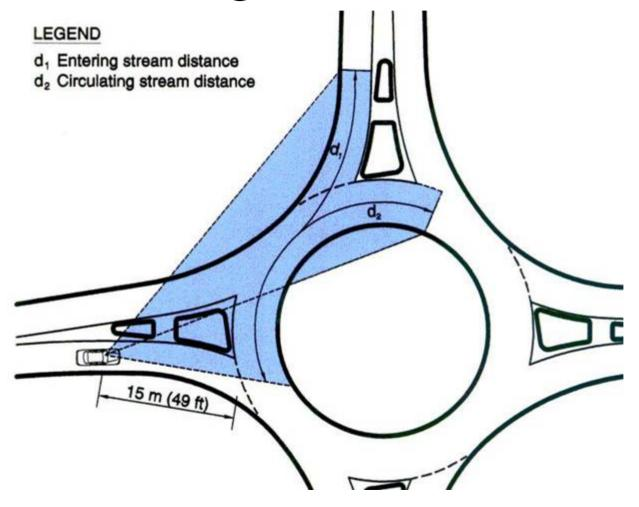
Approach Transitions

Woodinville, WA





Sight Distance





Approach Sight Distance

Juneau, AK

- Sight distance easily reviewed using model
- Visibility of central island, circulation vehicles, and signing easily
 checked





Entering Sight Distance

Woodinville, WA





Circulating Sight Distance

Woodinville, WA





Pedestrian View

Juneau, AK





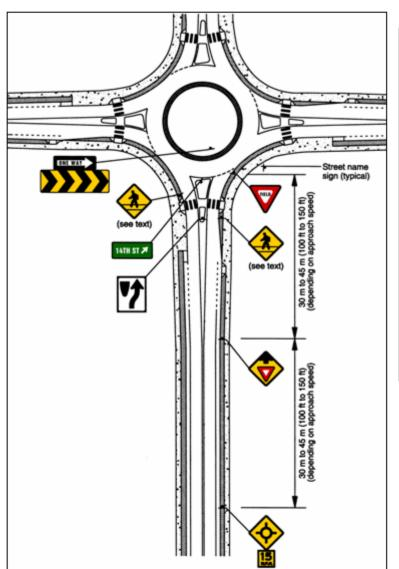
Pedestrian View

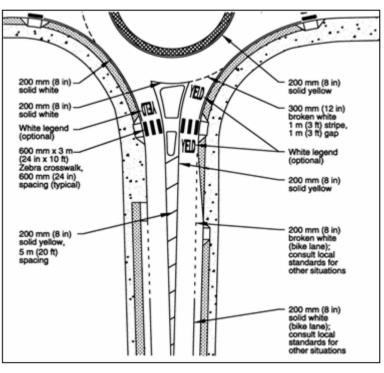
Woodinville, WA





Signing and Pavement Marking







Signing and Pavement Marking

Juneau, AK





Impacts to Adjacent Development

- Circulating roadway proximity to structures
- Wall requirements
- Business signage
- Access issues



Proximity of roundabout to structure a major concern





Proximity of roundabout to structure a major concern





Retaining wall, service station sign and access Woodinville, WA





Other Applications

- Project in San Diego County
- Client requested a rural treatment with shoulders
- High speed approaches and significant peak hour volumes
- Vertical barrier defining outside edges of the roundabout desired for safety



San Diego County

- Client requested a rural treatment with shoulders
- High speed approaches and significant peak hour volumes
- Vertical barrier defining outside edges desired
- Community interest high





San Diego County

- Raised barrier curb proposed with shoulders
- Used by WSDOT in rural application
- Roundabout edges defined maintaining rural feel
- Community acceptance high





San Diego County

Drivers Eye View





Conclusions

- Design visualization can be an effective tool for checking roundabout designs
- Sight distance, signing, and pavement markings are easily checked
- Grading and ride issues can be more fully investigated
- The public responds well to driver's eye viewpoints, often relieving concerns about how to drive roundabouts



Juneau Roundabout Status May 19, 2005





Questions?

Please contact:

Victor Salemann, P.E.
Transportation Group Manager
Bellevue, Washington Office
David Evans and Associates, Inc.

Phone: 425 / 586-9761 (Office)

425 / 922-7278 (Cell)

E-mail: vls@deainc.com

